FISH SPECIES USING THE FISH PASSAGE BETWEEN JAMUNA AND BANGALI RIVER AT SARIAKANDI, BOGRA

Zaman, M. and M. N. Naser

Department of Zoology, Faculty of Biological Science, University of Dhaka, Dhaka-1000, Bangladesh

Abstract

Sariakandi fish pass is unique connecting Jamuna and Bangali rivers through an engineered channel. A study was conducted on the fish pass aiming to improve fish diversity in north-west Bangladesh. Sampling at the fish pass, market census, interviewing the locals and focus group discussion were done to collect data from the study area. A total of 69 fish species under 9 orders and 26 families were recorded. Cypriniformes (22 species) was the most dominant order followed by Siluriformes (21 species), Perciformes (13 species), Clupeiformes (4 species), Synbranchiformes (4 species), Osteoglossiformes (2 species), Mugiliformes (1 species) and Tetraodontiformes (1 species). In total 30 threatened species in Bangladesh and globally recognized 9 species were recorded. This fish pass is not working during the dry or winter seasons but helps in the diversified fish migration diversity of Bengali and Jamuna river system during the flood time of Bangladesh. The present study recommends establishing effective fish passages in flood protection structures or dams in Bangladesh to retain the connectivity of fish migration routes and the improving of fish diversity.

Key words: Fish diversity; Fish pass; Threatened fishes; Bangali River; Jamuna River.

INTRODUCTION

Sariakandi Fish pass is the largest fish pass of Bangladesh constructed between 1999-2001 connecting the Jamuna river (west bank) and the Bengali river (east bank) at Debdanga of Kutubpur union of Sariakandi Upazilla, Bogra. The fish pass facilities was created by construction of 6 km embankment to join the Kalitola Groyne with the river bank protection works at Mathurapara. The construction of Brahmaputra-Jamuna right embankment (BRE) in the late 1960 affected the flooding pattern and fish production in the Bangali river and to overcome the effects later structure was built (IUCN 2002). The flood had a major impact on the geography of rivers in the northern region of Bangladesh. The Jamuna and the Teesta were created after a massive flood in 1787. It is speculated that the Bangali River (Fig 1) was born out of the changes of the Jamuna and the Teesta (Chowdhury 2012). The Jamuna and the Bangali River had good numbers of freshwater fishes before implementation of the Brahmaputra right embankment project. After the construction of BRE, fish production in the Bangali river was reduced drastically due to the disruption of the natural fish migration routes between these two rivers. After construction of the fish pass, the water volume and fish species of the Bangali River is increased (Moumita *et al.* 2011, Zaman *et al.* 2018).

A fish pass is a hydraulic structure that enables fishes to overcome obstructions in the passage to the spawning grounds and other upstream migration habitats (Bell 1986, Clay 1961). The concept of fish pass was introduced in Bangladesh in the 1990s and since then four fish friendly structures and fish passes have been built (IUCN 2002, Kabir 2010, Zaman *et al.* 2019). At present, reduction in the abundance of fish species from the inland waters is a burning issue in Bangladesh. The river fisheries of Bangladesh is being deteriorated day by day due to over fishing, construction of flood protection dams, destruction of natural breeding and feeding grounds, use of fertilizer, insecticides and manures etc. Therefore area basis study is required to identify the present status and causes of destruction of faunal diversity in different rivers of Bangladesh. The study was conducted to identify the present status of migratory fishes using the fish passes in flood season from the Banglal to the Jamuna river system.

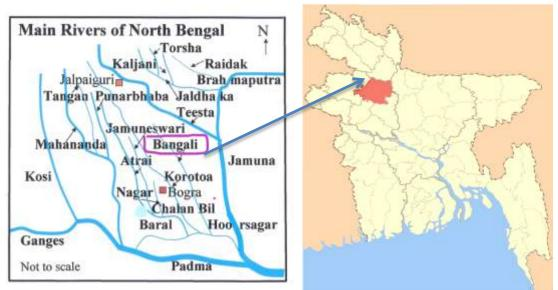


Fig. 1. Map of the Bangali River in Sariakandi, Bogra, Bangladesh.

Study area

MATERIAL AND METHODS

The field study was conducted in the Bangali river and the Jamuna river Sariakandi Fishpass at Sariakandi Upazilla, Bogra District, Bangladesh. Located between 24°'44' and 25°03' N latitudes and between 89°30' and 89°45' E longitudes (Fig 2a). Sariakandi fish pass is the most recent and modern, vertical slot type of fish pass (Fig. 2b), rectangular in shape, length 92.4 m and width is 15m. There are 3 separate and parallel passages in the pass (IUCN 2002).



Fig. 2. View of the study site: a. Aerial view; b. Vertical slot type fish pass.

Data collection

Data collection was conducted from May to August 2015. It was attempted with a view to assessing the availability of fishes using the fish pass during migration period. The data collection was made in respect to the fish fauna increase or decline causes created by the fish pass. For this study sampling at the fish pass, local market census, interviewing the inhabitants and focus group discussion were

considered as the procedural methods. Fish samples were collected from fishermen when on fishing. Fishermen used lift net, cast net, seine net, fish traps dharma jal, khepla jal and ber jal for the catch. Threatened fish samples were collected from the site, preserved in 7-10% buffered formalin solution for the identification and further study at Bergen Laboratory, Department of Zoology, University of Dhaka.



Fig. 3. Activities of a fisherman in the fish pass: a. Fisherman on fishing; and b. Using net to catch fish.

To collect data with questionnaire interviews, random sampling method was followed in 50 fishermen from nearby villages adjacent to fish pass. The interview of fishermen was made at home or on fish pass site during fishing (Fig. 3a and 3b). Local market also surveyed for fishes which were available round the year. Focus group discussions (FGD) for fishermen and cross-check interviews with key informants were used. A total of five FGDs were conducted. Each group size of the FGD was 7 to 10 fishermen. Cross-check interviews were made with key person as Upazilla Fisheries Officer. Water quality parameter data were collected by using Oxygen Meter (Lutron portable dissolved oxygen meter, model no. DO 5509) for oxygen detection, pH meter (Orion Laboratories, model 210A) for pH and TDS meter (UltrapenTM PT1) used to detect temperature and TDS.




Fig. 4. Fish passes in different countries: **a**. Richelieu River, Quebec, Canada; **b**. Elbe River, Germany; and **c**. Millville, California, USA.

Methodology of fish migration study

Fish passes have been developed mainly in North America and Europe for a very limited number of target species, mainly salmonids and clupeids. In these cases, the data is gathered from control station monitoring, trapping or surveillance or some marking, recapture and telemetry methods (Welcomme

1985). Thiem *et al.* (2011) made reports on spawning migrations of sturgeon affected by the construction of dams on Richelieu River, Quebec, Canada (Fig. 4a). They found barriers to migration to the imperilment of the sturgeon. Myers *et al.* (2001) studied ocean distribution and migration patterns of Yukon river chinook salmon. Direct information from high seas tagging studies indicates that Yukon river chinook salmon are concentrated in the Bering Sea. Fish pass designed for Eel and Elver in UK and Europe (Fig. 4b). The aim of the study was to produce design criteria and best practice designs for Eel and Elver passes (Solomon *et al.* 2004). The Coastal Conservancy (2004) reported inventory of barriers to fish passage in California's coastal watersheds (Fig. 4c), California's salmon, steelhead and other species are vitally dependent on the ecological integrity of dozens of streams and rivers. By following and on understanding the above literature the present attempt has been proceeded to observe the fish migration in the Jamuna river and Bangali river.

RESULTS AND DISCUSSION

Fish Movement

Information on fish movement through fish pass was acquired primarily by the fishermen fishing in the study area and secondarily from visual observations. Generally fish species take shelter in the Bangali river during flood recession period. During sampling period presence of these fish species migrating from Bangali river to Jamuna river were collected. The major type of fish species, which moves through the Sariakandi fish pass are listed in the Table 1.

Table 1. Number of collected	d fishes from the study area
------------------------------	------------------------------

No. of Orders	No. of Families	No. of Genus	No. of Species	No. of fishes observed passing fish pass		No. of fishes not observed passing fish pass	
			-	Genus	Species	Genus	Species
9	26	52	69	31	35	27	34

Type of fishes

A total of 69 species of fish belonging to 26 families of nine orders were recorded. Observation states that 51 genera contain the examined 69 species. Among them 35 fish species under 31 genera were observed crossing the fish pass. Fishermen catch showed some threatened fishes.

Order	Family Scientific name Local name		Status in BD	Global Status	
		Amblypharyngodon mola	Mola, Moa	LC	NE
		Amblypharyngodon microlepis	Mola, Molangi	LC	LC
		Systomus sarana	Sarputi	NT	LC
		Puntius chola	Chola puti	LC	LC
		Pethia conchonius	Kanchan puti	LC	LC
		Pethia ticto	Tit-punti	VU	LC
	Cyprinidae	Puntius sophore	Jat punti, Jati punti	LC	LC
		Aspidoparia morar Piyali		VU	NE
Curriniformas		Labeo rohita	Rui, Rohu	LC	LC
Cypriniformes		Labeo calbasu	Kalibaus	LC	LC
		Labeo bata	Bata	LC	LC
		Labeo boga	Bhangon, Bata	CR	LC
		Gibelion catla	Katla, Katol	LC	NE
		Cirrhinus cirrhosus	Mrigel, Mirka	NT	VU
		Cirrhinus reba	Tatkini, Bata	NT	LC
		Chela laubuca	Chhep Chela	LC	NE
		Rasbora daniconius	Darkina	LC	LC
		Osteobrama cotio	Dhela	NT	LC

 Table 2. Present status of fish biodiversity in Bangali River after establishment of fish pass

		Hypopthalmichthys molitrix	Silver carp	EXOTIC SP.	
		Botia dario	Rani	EN	LC
	Cobitidae	Lepidocephalichthys guntea	Puiya, Poa	LC	LC
		Canthophrys gongota	Gutum	NT	LC
		Gudusia chapra	Chapila	VU	LC
Chungiformos	Clupeidae	Corica soborna	Kachki	LC	LC
Clupeiformes		Tenualosa ilisha	Ilish (Juvenile)	LC	LC
	Engraulidae	Setipinna phasa	Phaisha	LC	LC
		Wallago attu	Boal	VU	NT
	Siluridae	Ompok pabda	Pabda	EN	NT
		Ompok bimaculatus	Kani pabda	EN	NT
	Pangasidae	Pangasius pangasius	Pangus	EN	LC
	Heteropneustidae	Heteropneustes fossilis	Shing	LC	LC
	Claridae	Clarius batrachus	Magur	LC	LC
		Clupisoma garua	Ghaura, Muribacha	EN	NE
		Pseudeutropius atherinoides	Batasi	LC	LC
	Schilbeidae	Ailia coila	Kajuli	LC	NT
		Ailia punctata	Banshpata	LC	NE
Siluriformes		Eutropiichthys vacha	Bacha	LC	LC
	Erethistidae	Conta conta	Bot Tengara	NT	NE
		Sperata aor	Guji ayr	VU	LC
		Sperata seenghala	Taila ayr	VU	LC
	~	Mystus tengara	Bujuri tengra	LC	LC
	Bagridae	Mystus vittatus	Tengra	LC	LC
		Mystus cavasius	Kabshi tengra	NT	LC
		Rita rita	Rita	EN	LC
	Amblycipitidae	Amblyceps laticeps	Chhota Shingi	VU	LC
		Bagarius bagarius	Bagha ayr	CR	NT
	Sisoridae	Hara hara	Kutakanti	LC	LC
		Notopterus notopterus	Pholi	VU	LC
Osteoglossiformes	Notopteridae	Chitala chitala	Chital	EN	NT
Mugiliformes	Mugulidae	Rhinomugil corsula	Urol		LC
in agrintor mes	Belonidae	Xenentodon cancila	Kaikka, Kakila		NE
	Channidae	Channa punctatus	Taki		
		Channa marulius	Gojar	EN	LC
		Channa striatus	Shol	LC	LC
		Channa orientalis	Gachua	LC	LC
	Ambassidae	Chanda nama	Chanda	LC	LC
Perciformes		Pseudambassis baculis	Phopha chanda	NT	LC
reichonnes	Ambassidae	Pseudambassis vacans Pseudambassis ranga	Lal chanda	LC	LC
	Nandidae	Nandus nandus	Bheda	NT	LC
	Anabantidae	Anabas testudineus	Koi	DD	DD
	Allabalitidae	Trichogaster fasciata	Kholisha	LC	LC
	Osphronemidae	Pseudophromenus cupanus	Koi bandi		
	Gobiidae	^		LC LC	LC NE
	Goolidae	Glossogobius giuris Mastacembelus armatus	Baila, Bele		
	Monte 1' 1		Baim, Gonti	EN	NE
Synbranchiformes	Mastacembelidae	Mastacembelus pancalus	Guchi baim	LC	
•	<u> </u>	Macrognathus aral	Tara baim	DD	LC
	Synbranchidae	Monopoterus cuchia	Kuchia	VU	VU
Anguilliformes	Ophichthidae	Pisodonophis boro	Bamosh, Kharu	LC	LC
Tetraodontiformes	Tetraodontidae	Leiodon cutcutia	Potka,Tepa	LC	LC

Green marked fishes found using the fish pass for migration; The status of Bangladesh is taken from IUCN Red-list (2015); NT=Near Threatened, EN= Endangered, VU= Vulnerable, CR= Critically Endangered, DD=Data Deficient, LC= Least Concern, NE= Not Evaluated.

Observation of fish migration

Observation of fish movement from Bangali to Jamuna river was the main objective of Sariakandi fish pass study. Migratory fish species included carps, catfishes, eels, gobies, knife fish, perches, miscellaneous species and prawns. The local fishes categorized into whitefish (carp fish) and blackfishes (catfishes) based on their migratory movements. The white fishes are Rui, Catla, Mrigel, Kalbaush, Gonia, Sarputi etc. of which Rui, Mirgel, Kalbaush are more dominant species than other species. In black fishes are Boal, Pabda, Tengra, Magur, Rita, Ayr, Koi, Shingi, Gulsha, Chital etc. Among them Chital, Gulsha and Rita were more dominant species than other species (Kumar 2016). Scientific names of the fishes are shown in the Tables (Table 2, 3 and 4). Fish fingerling, juvenile and adult movement was observed. From the abundance of species in the catch and the catch frequency related that the Carp fishes (Rui and Catla) are dominant species in the study area, of which Cypriniforme (22 species), (21species), Perciformes (13species), Clupeiformes(4species), Siluriformes **Synbranchiformes** (4species), Osteoglossiformes(2species), Mugiliformes(1species), Anguilliformes(1species) and Tetraodontiformes (1 species) (Table 2, Fig. 5). Among the recorded families Cyprinidae was the most dominant family with 19 species recorded. In Siluriformes 21 species found from 9 different families.

Threatened fish status

About 69 species were found using fish pass where 30 are threatened (2 critically endangered, 10 endangered, 9 vulnerable and 9 near threatened) (IUCN BD/IOIS status) in Bangladesh. In global perspective 9 species found of which 2 vulnerable, 1 endangered and 6 near threatened fishes. A good number (30) of vulnerable and endangered fishes (Fig. 5) found to be using the fish pass (Table 3).

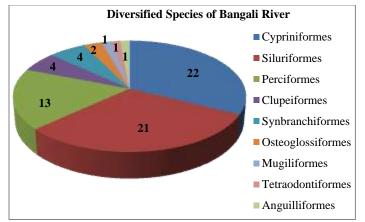


Fig. 5. Composition of diversified species under different orders in the study area

Status	Species found in Bangladesh	Globally found Species
Vulnerable (VU)	Pethia ticto, Aspidoparia morar, Amblyceps laticeps, Gudusia	Cirrhinus cirrhosis, Monopterus
	chapra, Wallago attu, Sperata aor, Sperata seenghala, Notopterus	cuchia
	notopterus, Monopterus cuchia,	
Endangered (EN)	Botia dario, Chela laubuca, Ompok pabda, Ompok bimaculatus,	Conta conta
	Pangasius pangasius, Clupisoma garua, Rita rita, Chitala chitala,	
	Channa marulius, Mastacembelus armatus	
Near Threatened	Systomus sarana, Cirrhinus cirrhosus, Cirrhina reba, Osteobrama	Wallago attu, Ompok pabda, Ompok
(NT)	cotio, Canthophrys gongota, Mystus cavasius, Pseudambassis	bimaculatus, Bagarius bagarius,
	baculis, Nandus nandus, Conta conta	Chitala chitala, Ailia coila
Critically	Labeo boga, Bagarius bagarius	
Endangered (CR)		

Green marked fishes found using the fish pass for migration

Physico-chemical factors in the fish pass

Fish passage success influenced by physico-chemical factors. Field study conducted in Sariakandi at 26.3 to 28.1^oC temperature, pH found 8.66 in upstream and 8.50 in downstream. Dissolved oxygen (DO) found to be 5.7-8.13 mg/L in upstream and 4.9-5.2 mg/L in downstream of the water. TDS found ton be 43-46 ppm. Water depth, velocity and flow condition found favorable for fish migration in study site (Biswas 2007).

Fish	Maximum Length (cm)	Sample length (cm)	Habitat, abundance, seasonal availability	Feeding habit
Rani (Botia dario)	15.1	3.1	North Bengal rivers, hill streams of Chittagong	Snail, worm, small shrimp
Lal chanda (Pseudambassis ranga)	8	3	Freshwater streams, rivers. Abundant in rainy season	Zoobenthus, worm, benthic crustaceans
Batashi (Pseudeutropius atherinoides)	8	4.1	Amphidromous, breed in mid-May to July, abundant in Oct-Dec	Algae, plant material, debris
Kholisha (<i>Trichogaster fasciata</i>)	10	4.3	Freshwater areas, beels, flood plains, breed several times on stagnant water of paddy field during monsoon	Omnivore, feed on insect larvae.
Kaikka (Xenentodon cancila)	40	8	Canal, beel, large and medium size rivers, slow flowing pools.	Predator, live feeder, feeds on live fish, tadpoles.
Koi Bandi (Pseudophromenus cupanus)	7	4	Benthopelagic, shallow water, paddy field, beels.	Insects, zooplankton
Bot tengara (Conta conta)	7.8	5	Rivers of North Bengal, torrential habitat.	Mud and benthic organism
Potka (<i>Leiodon cutcutia</i>)	13.2	3.5	River, beel, canals and pond	Shells of molluscs and crustaceans
Silver carp (Hypopthalmichthys molitrix)	105	15	Culture fish, naturally occurs in river system	Phytoplankton, zooplankton
Rui (<i>Labeo rohita</i>)	61	9.3	Beels, floodplains, clear sluggish streams, inundated paddy field. Spawn on May-July in shallow water or rivers.	Column feeder of mid water, algae, protozoans, higher plants, insect larvae, crustaceans
Chhep Chela (Chela laubuca)	6.7	5.1	Rivers, canal, ponds. Spawn in shallow water	Larvivorous, insects, stem and leaf tissue
Kutakanti (Hara hara)	6.2	4.5	Muddy river bed (Dinajpur, Sylhet, Mymensign)	Benthic organisms
Bamosh (Pisodonophis boro)	66	9	Shallow beels, mud holes.	Small fishes, tadpole, aquatic insects
Chhota Shingi (Amblyceps laticeps)	8.5	6	Dahuki river near Sylhet, Rangpur, Netrokona	Shells of molluscs and crustaceans
Kajoli (<i>Ailia coila</i>)	15.4	5.4	Major freshwater rivers and connected waters	Carnivore, but occasionally feed algae, debris.
Dhela (Osteobrama cotio)	10.8	4	Rivers, canals, beels. Abundance reduced. Breeding starts early monsoon, continue till September.	Omnivore, surface feeder. Algae, protozoan, crustaceans, aquatic insects

Table 4. Collected sample fishes habitat and feeding behaviour

Threatened fish samples were collected from the site, preserved for identification in laboratory (Table 4, Fig. 6). This maiden study of fish fauna recorded a total 69 species including 68 species indigenous and 1 exotic. Fish hatching, juvenile and adult movements were observed in fish pass but maximum fishes were juvenile in size. Fishes were caught when they using fish pass from Bangali River to Jamuna river. The fish size and fish catch indicates that the juvenile species migrates from Bangali

river to Jamuna mostly. Exotic species (*Hypopthalmichthys molitrix*) were adult in size, which is popular in Bangladesh, probably escaped from adjacent aquaculture pond during heavy flood. Abundance of threatened fish species among the total catch strongly reflecting its potentiality to be an excellent site for natural conservation. Mass awareness is required for the fishermen to save the threatened fish fauna of the rivers. There should be a strong implementation of conservation laws and acts to make free from illegal catch in fish pass area.



Fig. 6. Fishes found using the fish pass: a. Rani (Botia Dario); b. Chanda (Pseudambassis ranga); c. Batashi (Pseudeutropius atherinoides); d. Kholisha (Trichogaster fasciata); e. Kaikka (Xenentodon cancila); f. Koi Bandi (Pseudophromenus cupanus); g. Bot Tengara (Conta conta); h. Potka (Leiodon cutcutia) i. Silver carp (Hypopthalmichthys molitrix) and Rui (Labeo rohita); j. Chhep Chela (Chela laubuca); k. Kutakanti (Hara hara); l. Bamosh (Pisodonophis boro); m. Chhota Shingi (Amblyceps laticeps) n. Kajoli (Ailia coila) o. Chingri (Insects); and p. Dhela (Osteobrama cotio)

A range of studies have been documented that their efficiency of fish passes can be highly variable (Marmulla and Larinier 2011). Sturgeon spawning migration on Richelieu river, Quebec, Canada fishway resulted 82.2% (88 of 107) fishes passing through fish pass. The remaining individuals either

made no attempt. Which indicate successful ascension occurred (Thiem *et al.* 2011).Restoring connection of riverine systems that have been fragmented by dams is a critical step towards rebuilding fish population and preventing extinction. Fish ways are regarded as potential strategy for mitigating the installation of barriers.

Fish pass between Jamuna and Bangali river study shows that fish way has a positive impact on fish migration. Resulting an improved livelihood of the rural people living at the adjacent villages around the fish pass. After construction of the fish pass, the water volume and fish species of the Bengali River is increased along with the fish diversity and fish biomass. Study showed a good number of threatened species taking the fish pass which indicates faunal exchange between the rivers through fish pass. Water parameters, depth, velocity and flow were also favourable for fishes. Study showed in 69 species, 30 threatened species (IUCN, BD 2015) passing fish pass where 9 species are globally threatened, which may extinct in near future due to improper management. From this study it is evident that fish pass aided in improving the fish diversity in Jamuna river by adding fish from Bangali river system. Further study on the aspect could enlight more information of fish migration habits.

ACKNOWLEDGEMENTS

This study was the part of the Ph.D. research of M. Zaman under supervision of Professor Dr. M. N. Naser. MZ received the prestigious scholarships from the Prime Minister's Office for this work. In addition, research fund received from the Center for Environment and Geographic Information Services (CEGIS) Bangladesh.

REFERENCES

- Bell, M. C. 1986. *Fisheries handbook of engineering requirements and biological criteria*. US Army Corps of Engineers, North Pacific Division, Portland., pp. 231-273.
- Biswas, R. K. 2007. *Study of the Operational Management of Sariakandi Fishpass*. M. Sc Thesis, Department of Water Resources Engineering, BUET, Dhaka. 44 pp.
- Chowdhury, M. H. 2012. Bangali River. *Banglapedia: National Encyclopedia of Bangladesh*. 2nd ed. Asiatic Society of Bangladesh. 5 pp.
- Clay, C. H. 1961. *Design of Fishways and Other Fish Facilities*. Dept. of Fisheries of Canada, Ottawa, Canada. 301 pp.
- Encyclopedia. 2007. Freshwater Fishes of Bangladesh. Vol 23. Asiatic Society of Bangladesh. 251 pp.
- IUCN. 2002. Fish Pass and Fish Friendly Regulators Study. Final Report. Fourth Fisheries Project, Department of Fisheries, Government of Bangladesh., pp. 7-79.
- IUCN Bangladesh. 2015. Red Book of Threatened Fishes of Bangladesh. IUCN-The World Conservation Union, Dhaka, Bangladesh., pp. 49-314.
- Kabir, S. M. H. 2010. Sariakandi Fish Pass: A Modern Fish Friendly Structure of Bangladesh. Global Warming Bangladesh Fisheries Convention- 2009. Department of Zoology, Rajshahi University., pp. 1-3.
- Kumar, B. 2016. Hydraulic Impact on Fish Migration in Sariakandi, Fish Pass of Bangladesh. *International Conference and Ecohyhydrology for Fish Passage*. **2**: 19.
- Marmulla, G. and M. Larinier, 2011. Fish Passes: Types, Principles and Geographical Distribution an Overview. *Proceedings of the second international symposium on the Fish Pass, FAO.* VialedelleTerme di Caracacalla, Roma, Italy., pp. 1-22.

- Moumita, D., M. A. Hussain, M. M. Alam, A. G. Mazlan, and K. D. Simon, 2011. Impact of Sariakandi fish pass on fisheries diversity of Bangali river, Bogra, Bangladesh. AACL Bioflux. 4(5): 621-626.
- Myers, K. W., R. V. Walker and N. D. Davis, 2001. Ocean Distribution and Migration Patterns of Yukon River Chinook Salmon. High Seas Salmon Research Program, SAFS-UW-0109. 11 pp.
- Solomon, D. J. and M. H. Beach. 2004. Fish Pass design for Eel and Elver (*Anguilla anguilla*). Environment Agency, R&D Technical Report W2-070/TR., pp. 19-24.
- The Coastal Conservancy. 2004. Inventory of Barriers to Fish Passage in California's Coastal Watersheds. *State Coastal Conservancy Report*, Oakland, CA 94612. 91 pp.
- Thiem, J. D., T. R. Binder, J. W. Dawson, P. Dumont, D. Hatin, C. Katopodis, D. Z. Zhu and S. J. Cooke. 2011. Behaviour and passage success of upriver-migrating lake sturgeon Acipenser fulvescens in a vertical slot fishway on the Richelieu River, Quebec, Canada. Endang Species Res. 15: 1-11.
- Rahman, A. K. A. 2005. *Freshwater Fishes of Bangladesh*. 2nd ed. Zoological society of Bangladesh. 394 pp.
- Welcomme, R. L. 1985. River Fishes, FAO Fish, Technical Bulletin Paper. 358 pp.
- Zaman, M. and M. N. Naser. 2018. Fish Biodiversity and Migration in Sariakandi Fish Pass of Bangladesh. *BAPA-BEN*. Pp. 172-179.
- Zaman, M., U. K. Navera, A. Hassan and M. N. Naser. 2019. Effective Fish Pass: An Environmental Friendly Approach for Bangladesh Flood Control and Road Infrastructure. *FAN Bangladesh*. 5: 12-14.